NNAA



Implementation plan for the UN-GGIM GGRF Resolution

Dr. Daniel Roman Chief Geodesist, NGS

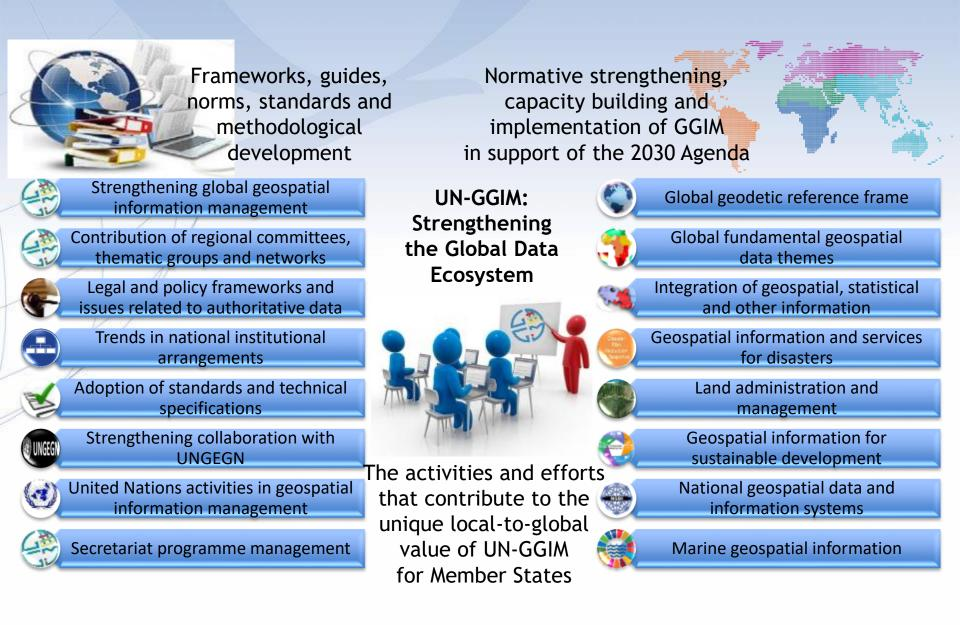


What is UN-GGIM?

UN-GGIM

- Committee of Experts on Global <u>Geospatial Information</u> Management
- Economic and Social Council on 27 July 2011
- To promote international cooperation in the field of global geospatial information
- TOR: Committee comprised of experts from all Member States, as well as experts from international organizations as observers.
- UN-GGIM-Regionals
- UN-GGRF WG => Subcommittee on <u>Geodesy</u>

geodesy.noaa.gov



UN-GGIM: Global meetings

Annual Sessions of the UN-GGIM Committee of Experts:

- 1. Seoul, Republic of Korea, October 2011
- 2. UNHQ, New York, August 2012
- 3. Cambridge, United Kingdom, July 2013
- 4. UNHQ, New York, August 2014
- 5. UNHQ, New York, August 2015
- 6. UNHQ, New York, August 2016
- 7. UNHQ, New York, August 2017

High-Level Forums on Global Geospatial Information Management:

- 1. Seoul, Republic of Korea, October 2011
- 2. Doha, Qatar, February 2013
- 3. Beijing, China, October 2014
- 4. Addis Ababa, Ethiopia, April 2016
- 5. Mexico City, Mexico, November 2017



UN-GGIM: Integration of regions Establishing a regional architecture of UN-GGIM

UN-GGIM Bureau:

Co-Chairs: USA, China and the Netherlands; Rapporteur: Cameroon

UN-GGIM Regional Committees & Chairs:

- Asia-Pacific: Japan
- Americas: Mexico, Chile
- Europe: Sweden
- Africa: Ethiopia
- Arab States: Saudi Arabia

UN-GGIM International Networks:

Geospatial Societies, Academic Network, Private Sector Network

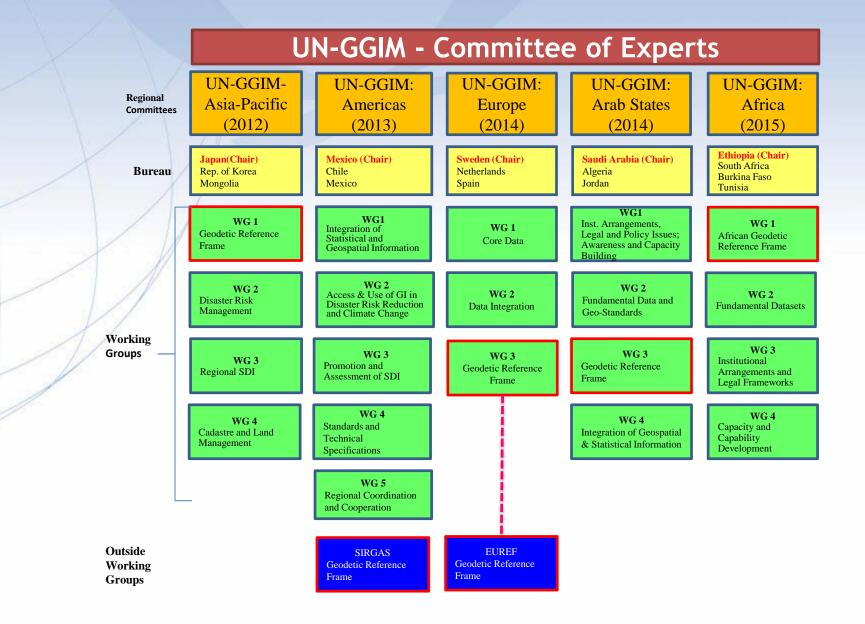


United Nations Secretariat Global Geospatial Information Management

Positioning geospatial information to address global challenges

ggim.un.org

geodesy.noaa.gov



NOAA

www.ngs.noaa.gov



United Nations SubCommittee on Geodesy

UN SCoG

NOAA's National Geodetic Survey Positioning America for the Future geodesy.noaa.gov Americas Members on UN SCoG 1. Argentina - Diego Piñón. Email dpinon@ign.gob.ar Director of Geodesy, National Geographic Institute 2. Canada - Calvin Klatt. Email calvin.klatt@canada.ca Director and Chief Geodesist, Canadian Geodetic Survey 3. Mexico - Francisco Javier Medina Parra Email: Francisco.Medina@inegi.org.mx Director of Geodetic Framework, National Institute of Statistics and Geography 4. United States of America - Daniel Roman Email: dan.roman@noaa.gov Chief Geodesist, National Geodetic Survey, National Oceanic and Atmospheric

Administration

- 5. Vacant
- 6. Vacant
- 7. Vacant

The mandate



The UN-GGIM Committee of Experts

- Endorsed the global geodetic roadmap as a "principlebased briefing document for national Governments"
- Welcomed the development of an implementation plan to link the road map recommendations to national policy developments
- Elevated the GGRF working group (WG) to a Sub-Committee on Geodesy (SCoG) to strengthen the GGRF
- Requested the development of a position paper to define the appropriate governance arrangements for the GGRF

www.ngs.noaa.gov



The vision of the implementation plan



"An accurate, sustainable and accessible Global Geodetic Reference Frame to support science and society"

geodesy.noaa.gov

GGRF road map key issue categories



geodesy.noaa.gov

Organisational structure

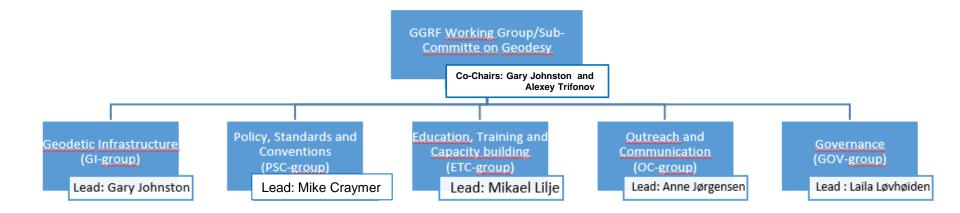


Figure 2: Organisation of work

Geodetic Infrastructure



Current situation

nnae

- Significant investment in geodetic infrastructure by member States
- Coordination undertaken by the International association of Geodesy (IAG) and its technique services
- Geographical distribution of infrastructure is biased towards Northern
- Gaps in the networks of infrastructure exist, even in the North
- Many of the legacy infrastructure are aging and difficult to maintain, and some do not meet current and planned future specification requirements
- Operating costs for geodetic infrastructure are a risk for sustainable operation
- GNSS contributes to the GGRF in a variety of ways
- GNSS is the primary means of accessing the GGRF
- Coordination across nations, regions and globally is not always fully effective

Geodetic Infrastructure



Recommendations

- Member States establish sufficient geodetic infrastructure to allow efficient and accurate access to the GGRF. Member States who have the capacity to assist those countries with less capacity do so through bi-lateral and multi-lateral agreements or other arrangements
- Member States, working within a coordinated science plan developed by the IAG, commit to maintain current investments in the existing Core Observatories in order to ensure the continuation of the provision of services
- Member States make efforts to upgrade the current observing systems at geodetic observatories, in particular VLBI and SLR instruments to next generation technologies
- Member States support the IAG's continued efforts to quantify through simulation the global distribution and specification requirements for geodetic observatories
- Member States commit to fill the gaps where Core Observatories are needed in order to ensure an optimal geometry and coverage wherever they may exist

Data sharing, Policy, Standards and Conventions



Current situation

- Geodetic data sharing is inconsistent across Member States and the UN-GGIM regions at this time
- A lack of reliable internet access, and concerns about conflicting commercial arrangements, sovereign security, and other associated legal impediments limit effective data sharing
- A sparseness of infrastructure, technical expertise, and coordination also impedes sharing of some data types
- IAG has developed policies, standards and conventions that are openly shared
- Data sharing needs to be undertaken with full consideration of licensing, quality, liability, authority, and security issues, while at the same time respecting local and national legal and policy frameworks

Data sharing, Policy, Standards and Conventions



Recommendations

nna

- Member States support the efforts already undertaken by IAG and standards organisations such as ISO toward geodetic standards, and make these standards openly available.
- Member States more openly share their data, standard operating procedures, expertise, and technology
- Member States resolve their concerns that currently limit data sharing and establish appropriate governmental mandates where required, as a valuable contribution to the enhancement of the GGRF

www.ngs.noaa.gov

GGIM

RORR CONTRACTOR

Education, Training, and Capacity Building

Current situation

- Utilisation of the GGRF helps build a foundation for a country's development and sustainability. A lack of geodetic skills blocks this utilisation. Hence, a lack of geodetic competence and capability hinders a Member States development and sustainability
- The skills required to install and operate geodetic instruments, and analyse the data, are very specific and mastered by only a small number of people worldwide
- The aforementioned skillsets are not generally taught in mainstream higher education programs
- Some countries have geodetic capability, but only in small numbers of people, resulting in reduced capacity to contribute to the GGRF
- Other countries have neither capability nor capacity
- IAG and FIG currently offer some capability development activities

www.ngs.noaa.gov

GGIN

ROAR HOLE

Education, Training, and Capacity Building

Recommendations

- Development organisations consider investments in national and regional geodetic capacity building to ensure efficient access to, and utilisation of, the GGRF in developing countries.
- Member States, in cooperation with the IAG, establish a global geodetic technical assistance program
- Member States, which have the capacity, assist Member States with less capacity to build sufficient geodetic capacity to efficiently and accurately access and utilise the GGRF in order to realise the sustainable development goals.
- Member States take actions to ensure educational and research institutions recognise the importance of geodetic science, and increase the availability of geodetic-focused degrees and programs of study, as well as increase the number and availability of geodetic courses in other associated degrees.
- Member States openly share all geodetic skills



Communication and Outreach



Current situation

- General awareness around the value proposition of the GGRF is necessary for its sustainability
- If decision makers do not understand the value of an investment in the GGRF, then they are unlikely to prioritise GGRF investments above other initiatives
- Geodetic science is not well understood by decision makers, particularly at the political level
- Geodesy is inherently a complex field of science, and communicating the nuances of geodetic science to a diverse audience is not an easy task
- The lack of available communications tools and skills limits the geodetic effectiveness of outreach, and jeopardises the sustainability of the GGRF accordingly



Communication and Outreach



Recommendations

- Member States cooperate to establish an agreed and coordinated global geodetic outreach program
- Member States support and enhance outreach in accordance with the global geodetic outreach program
- Member States initiate, encourage, and promote better outreach cooperation between national communications experts and geodetic experts
- Member States use the developed communication strategy and tools (including newsletters, video, unggrf.org and social media @unggrf) for the purpose of raising the base level of awareness around the benefits of the GGRF to society
- If necessary, Member States translate communication tools into multiple languages to make them understandable on a national basis

www.ngs.noaa.gov

Governance



Current situation

- There are currently a variety of governance mechanisms in place that loosely coordinate the maintenance and development of the GGRF including the IAG and its technique services. These governance mechanisms are not sufficient to ensure the sustainability of the GGRF in an optimum way
- Some bilateral agreements exist between space agencies and national mapping organisations, but there is no comprehensive internationally binding governance for the GGRF
- Contributions to the GGRF are given by individual Member States with no guarantee of availability and continuity in the long term
- There is very little political visibility of the role the GGRF plays in their State, which may be improved by more robust intergovernmental arrangements
- The role of regional entities, some of which are only recently established, needs to be enhanced

www.ngs.noaa.gov

Governance



Recommendations

NOAA

- The Member States note the importance of effective governance to the sustainability and enhancement of the GGRF
- The Members States collectively commence the development of an implementation plan for the recommendations in the GGRF road map

Summary



The highlights of the 5 categories of action issues are:

- Actions must be taken to maintain and upgrade current national infrastructure and secure all Member States accurate access to the Global Geodetic Reference Frame;
- Member States are urged to support efforts to develop geodetic standards, and more openly share their data, standardised operating procedures, expertise, and technology;
 - Actions must be taken to raise geodetic competence and skills, as a lack of geodetic capability currently limits utilisation of the global geodetic reference frame in many countries, and hinders their achievement of the sustainable development goals. It also threatens the development and sustainability of the Global Geodetic Reference Frame;
- Actions must be taken to raise the general awareness around the value proposition of the Global Geodetic Reference Frame
- Actions must be taken to improve the Global Geodetic Reference Frame governance mechanism, as this is needed to ensure the sustainability and improvement of the Global Geodetic Reference Frame.

www.ngs.noaa.gov





QUESTIONS?





UNIVERSIDAD NACIONAL DE CUYO

NOAA

MENTOF



FACULTAD DE INGENIERÍA



UNIVERSIDAD

MAZA

SIRGAS as defined by SIRGAS

- Is the Geocentric Reference System for the Americas
 - Corresponds to the ITRS
 - Includes the definition and realization of a vertical reference system
- UNRCC-Americas 7th Conference recommended adoption of SIRGAS for **all** of the Americas
 - SIRGAS is a member of the IAG Commission 1 through SC
 1.3b (Regional Reference Frame for South- and Central America)
 - Working Group of the Cartographic Commission of the PAIGH

SIRGAS Structure

- US Concerns
 - Functionally a <u>scientific</u> organization only
 - Limited in scope of constituency (IAG SC 1.3b)
 - Permanently <u>assists</u> UN-GGIM-Americas
 - <u>Outside</u> of the UN <u>governance</u> structure
- Potential Remedies for Organization
 - Include IAG SC 1.3c (Ref. Frame for N. America)
 - Include IAG SC 2.4b (Grav. & Geoid for S. America)
 - Include IAG SC 2.4c (G. & G. for N. & C. America)
 - Needs to be <u>inside</u> the UN <u>Governance</u> Structure or have a counterpart inside

geodesy.noaa.gov

IAG Commission Structure

	SC 1.3 Regional Reference Frames Chair: C. Bruyninx (Belgium)	SC 2.4: Region Chair: M.C. Pa
	SC 1.3a Europe	SC 2.4a Europ
	Chair: M. Poutanen (Finland) SC 1.3b South and Central America	Chair: Heiner I SC 2.4b South
2	Chair: W. Martinez (Colombia)	Chair: M.C. Pa
	SC 1.3c North America	SC 2.4c Centra
~	Chairs: M. Craymer (Canada) and D.	Chairs: M. Ver
	Roman (USA)	SC 2.4d Africa
//	SC 1.3d Africa	Chair: Hussein
	Chair: E. Saria (Tanzania)	SC 2.4e Asia-P
	SC 1.3e Asia-Pacific	Chair: Jay Hyo
	Chair: J. Dawson (Australia)	SC 2.4f Antarc
	SC 1.3f Antarctica	Chair: Mirko S
	Chair: M. Horwath (Germany)	

nal Geoid Determination acino (Argentina) **be** Denker (Germany) n America acino (Argentina) al and North America ronneau (Canada) n Abd-Elmotaal (Egypt) Pacific oun Kwon (Korea) ctica Scheinert (Germany)