

Workshop for the Implementation of the GGRF in Latin America Buenos Aires, Argentina, Sep. 16 – 20, 2019.

Sustainability of the regional reference frame organization in Latin America



Claudio Brunini

Argentinean-German Geodetic Observatory (AGGO) CONICET

Facultad de Ciencias Astronómicas y Geofísicas, Universidad Nacional de La Plata, La Plata, Argentina

πп

Laura Sánchez Deutsches Geodätisches Forschungsinstitut Technische Universität München (DGFI-TUM) München, Germany

The GGRF road map

Data sharing \Rightarrow Development of geodetic standards and open geodetic data sharing are required to enhance and develop the Global Geodetic Reference Frame (GGRF).

Education and capacity building Appropriate geodetic skills and educational programs are essential for the development, sustainability and utilization of the GGRF.

Communication and outreach It is imperative to develop communication and outreach programs that enable the global geodetic reference frame to be more visible and understandable to society.

Geodetic infrastructure A more homogeneous distribution of geodetic infrastructure is needed to develop and utilize an accurate GGRF.

Governance The development and sustainability of the global geodetic reference frame is reliant on an improved governance structure

More than 25 years

SIRGAS was established in 1993 by the International Conference for the Definition of a South American Geocentric Reference System, jointly convened by the IAG, PAIGH & DMA. Its objective is to define, realize and maintain the 3-D geocentric reference system for the Americas, including a globally consistent system for physical heights (2011 Statute). Today, 21 countries in the Americas are formally present in SIRGAS.



Forefront science at the service of the region

Commission 1, 'Reference Frames' Sub-commission 1.3b, 'Regional Reference Frames' 'South and Central America'

Working Group Cartography Commission



Joint Action Plans 2013-2015 & 2016-2020 to Expedite the Development of the Spatial Data Infrastructure of the Americas

SIRGAS governance

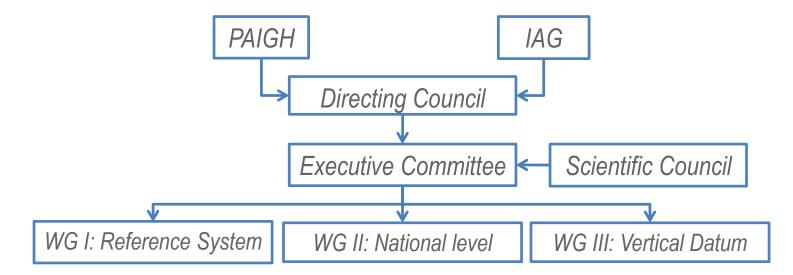
The operation of SIRGAS is regulated by a Statute established in 2002 and revised in 2011.

It allowed to reasonably and harmoniously manage all disputes raised in these years, demonstrating to be an efficient instrument of governance.

According to the Statute:

The highest authority of the organization is the Directing Council, consisting of one representative from each country (in most cases appointed by the national mapping agencies), one from the IAG and one from the PAIGH.

It delegates to the Executive Committee the responsibility of managing the daily businesses of the organization.



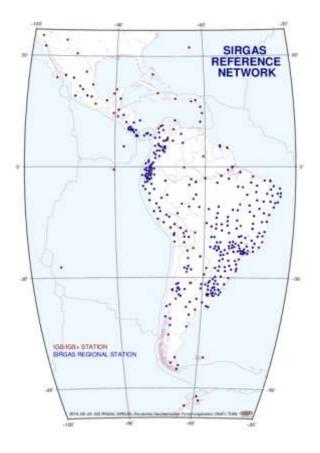
SIRGAS is the reference frame in 15 countries

Argentina Bolivia Brazil Chile Colombia Costa Rica Ecuador El Salvador French Guyana Guatemala Mexico Panama Peru Uruguay Venezuela



SIRGAS coordinates the largest observing infrastructure

> 400 Continuous Operating GNSS Stations



SIRGAS developed a powerful processing infrastructure

10 Analysis Centers (9 in Latin America + 1 in Germany) for processing SIRGAS data;

2 Combination Centers (1 in Latin America + 1 in Germany) for combining solutions;

2 Atmospheric Analysis Centers (both in Latin America) for monitoring the ionosphere and the troposphere and effects on GNSS;

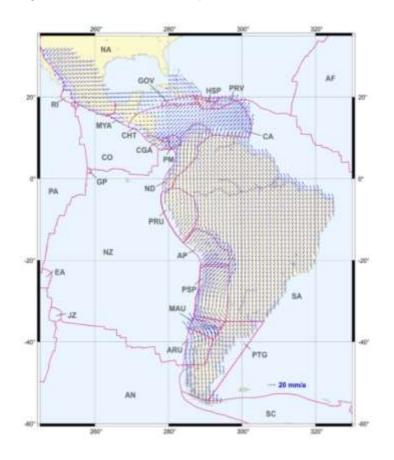
2 Data Centers (1 in Latin America + 1 in Germany) for Vertical Datum realization.



Ecuador	Proc	1
Venezuela	Proc	
Brazil	Proc/Comb	
Colombia	Proc	3
Chile	Proc + Exp	
Argentina	Proc	
Mexico	Proc	
Uruguay	Proc	
Germany	Proc/Comb/RNAAC	

SIRGAS products over 25 years

Uninterrupted series of products timely released to and used by the community; SIRGAS products fulfill the highest international standards (IERS); Precise station positions and velocities full consistent with ITRF; Continuously updated velocity models for interpolation.



SIRGAS fosters HR qualification



6 SIRGAS Schools 603 attendants 17 countries/school on average

> E.g.: SIRGAS School on RT GNSS Chile, October 2012

13 workshops396 participants10 countries/workshop on average

E.g.: SIRGAS Workshop in VRS Costa Rica, November 2017



SIRGAS is the largest geodetic forum of Latin America

One general meeting (since 2009 Symposium) per year since 1993 >2000 participants 15 countries/symposium on average 62 presentation/symposium on average



E.g.: SIRGAS Symposium 2018 Mexico, October 2018

SIRGAS keeps a geo-portal open to the world

www.sirgas.org

Continuously updated web page Spanish, Portuguese and English Documentation of all government acts Technical guidelines and procedures

Complete metadata Interactive maps Presentations, publications, newsletters Historical information



Sistema de Referencia Geocéntrico para las Américas (SIRGAS)

the GORF IN LARK

annie Armi Arberti

International Inc. 788, 1974.

The do Algorith, Stanish

IL B Workshop C

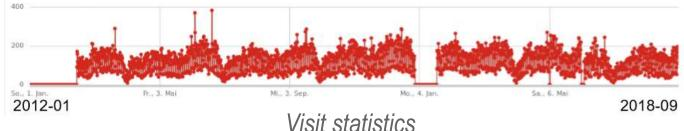
The structure brand

Aug. 2.4, 1914

and in 18-14, 2211

tiganización	SIRGAS: Sistema de Referencia Geocéntrico para las Américas SIRGAS es el Bistema de Referencia decolettivo para las Américas. Su definición es tetelas a la del Sirevra Internaciona de Fisierecca Terreste (TRS: International Terrestal Behrence System) y su realizador en tra conditación engueral del Maca trensatura de Terrestal Behrence. Sirevite (TRS: International Reference Terrest) y su realizador en tra conditación en subare verteca da de Adema del Machine de references (TRCA) se realizador en tetra conditación de la subare verteca de referencia fasado en altera eleptoritana eleptoritana de conceptoriente prometina y en numeros geopotenciales interferencia e subare Vej giobal convencional cone componente faca.
isteria de mitirencia IPIGAS	
eductores SIRGAD ed.SIRGAS-CON	
lague tomorferitum	
ROAD-RT	Aminica dal Sui selebrada on Asunatos, Paraguay, en 1983. Esta Contempola fue conversede y patrocinada por la
achie mainmaine	Ascitation Internativas de Geodesis (MG) International Association el Geodesy (1), el Institute Paramentoses de Geografia e Historia (PGH) y la US Defene Mapping Agency (NMA) assamble. Nettoset deceptrisi-intelligence Agency (MAA). El contrete Instal el SRGA Sistema de Defenencia Geodestrico para Anterca del Dar) har cardolado en felsera de Defenencia Geodestrico para la Anterca de detensión del mano de referencia (GRGASQUOI) y la reconsendación de la Organización de las Antercas la externativa del largo har cardolado en felsera de GRGASQUOI) y la reconsendación de la Organización de las Antercas.
RADRO IN CONTRACT	
ALIANS SHOAS	
deluctores	
Teentdadories.	Nextorere Unidae en su Septime Conferences Cartográfica de las Américas (NAvos Vels, enem 22 el 26 de 2001) sobre la adopción de SIRGAS como esterno de referencia eficial en batos he patien las Américas.
nih, Little & Contacto	10/10/10 an one community in the Common of Madazanean Research (-) on the 10/1 of tracks on the Commonweal (-)





SIRGAS has been endorsed by the main regional forums

2001: the 7th United Nations Cartographic Conference for the Americas (UN-RCCA) recommends that the countries of the Americas integrate to SIRGAS.

2005: the 8th UN-RCCA recommends that the countries of Central America and the Caribbean integrate to SIRGAS.

2013: the 2013-2015 Joint Action Plan to Expedite the Development of the Spatial Data Infrastructure of the Americas is established between PAIGH, CP-IDEA (later UN-GGIM:A), GeoSur and SIRGAS;

2016: the 2016-2020 edition of the Plan is established.

Both editions of the Plan stated: "To consolidate SIRGAS as single supplier of the geodetic reference frame for the region".

2015: UN-GGIM Americas defines the 'Marco Geoestadístico Espacial de las Américas (MEGA)', and recommends SIRGAS as its reference frame.

Summarizing

- More than 25 years of continuous work
- Forefront science at the service of the solution of 'real life' problems in the region
- Well established and unanimously respected rules of governance
- Officially adopted by 15 Latin American countries
- Coordination of the largest observational infrastructure in Latin America
- Development of a powerful data-processing infrastructure in Latin America
- Reliable and state-of-art products delivered to the community for more than 25 years
- Over 1000 persons from many countries benefited by capacity building activities
- Over 2000 persons from many countries interacting in meetings and symposia
- Dissemination of useful data and information through a continuous updated geo-portal
- Formal endorsements by the main forums of the region

SIRGAS is more than a scientific-technical advisory group: it is an operating organization that coordinates a powerful observation and analysis infrastructure and generates reliable and community-accepted products, outreach and capacity building.

The implementation of the UN resolution on the GGRF has opened a debate on how Geodesy should be represented in UN-GGIM: Americas.

We take for granted that this debate must start on the solid foundations constructed by SIRGAS and should turn around the changes that should be made in SIRGAS to better fit the GGRF roadmap.

• The last "S" of SIRGAS (the Americas) must be transformed into a tangible reality: Canada, US and the Caribbean must be effectively integrated into SIRGAS.

• Differences that may exist between North and South regarding technical and scientific criteria should be discussed and harmonized within SIRGAS.

SIRGAS Statute must be reviewed and the necessary changes must be made to better comply with the UN-GGIM structure.

Modificación o actualización del estatuto

Art. 33. Los órganos de SIRGAS (Art. 8) deben revisar el presente estatuto por lo menos cada ocho años...

• SIRGAS governance could be strengthened by demanding that countries officially designate national representatives (for example, using a procedure similar to that used by the Oiganization of American States) and that representatives be empowered to make binding decisions.

• Taking advantage that PAIGH is revising its own Statute, the two revisions could be carried out in parallel.

• This would open the possibility of improving the status of SIRGAS within the PAIGH structure (from a WG of the Cartography Commission to a statutory technical body?).

• SIRGAS WG II should be more intensely committed to the implementation of geodetic standards, mechanisms for data sharing and the improvement of observation infrastructure.

• Strong link must be established between SIRGAS WG II and representatives of the Americas in the UN-GGIM Subcommittee on Geodesy (could they be the same people?).

• New working groups could established for Gravimetry and Gravity Field in order to cover both the ITRF and the IHRF.

• The meaning of the 'G' in SIRGAS would change from 'Geocentric' to 'Geodetic'.

• The academic community must commit more intensely with training activities required for the development, sustainabilityt and use of the GGRF.

• The representation of this community in SIRGAS could be improved (including a representative of that community in the Directing Council? Creating a dedicated working group?).

• The 2016-2020 Joint Action Plan to Expedite the Development of the Spatial Data Infrastructure of the Americas should be revised (and eventually extended on time) for better fitting the GGRF roadmap.

• The close link that SIRGAS always maintained with the IAG must be preserved to ensure the connection with the scientific avant-garde.

Closing remarks

We have presented some ideas aimed at improving the articulation between SIRGAS and UN-GGIM Americas.

We believe that in order to better respond to the challenge that lies ahead, SIRGAS must implement some changes, and that those changes must arise from solid and broad consensus.