

## **Geoinformation and Navigation supported by the Geocentric Reference System for the Americas**



C. Brunini UNLP, Argentina



International Symposium on Global Navigation Satellite Systems, Space-Based and Ground-Based Augmentation Systems and Applications Berlin, Germany, October 10-11, 2011



- 1. General information regarding SIRGAS, its objective, infrastructure, human resources and products.
- 2. A few examples of the activities that are being performed in Latin American and Caribbean countries under SIRGAS coordination.





## **Geocentric Reference System**

## for the Americas

- Established as a Pan-American initiative in 1993.
- Co-sponsored by the International Association of Geodesy (IAG) and the Pan American Institute of Geography and History (PAIGH).
- More than 50 institutions from 18 countries in Latin America and the Caribbean are active in SIRGAS.
- Recommended by the United Nations
  Cartographic Conference for the Americas as official reference frame for the America's countries.

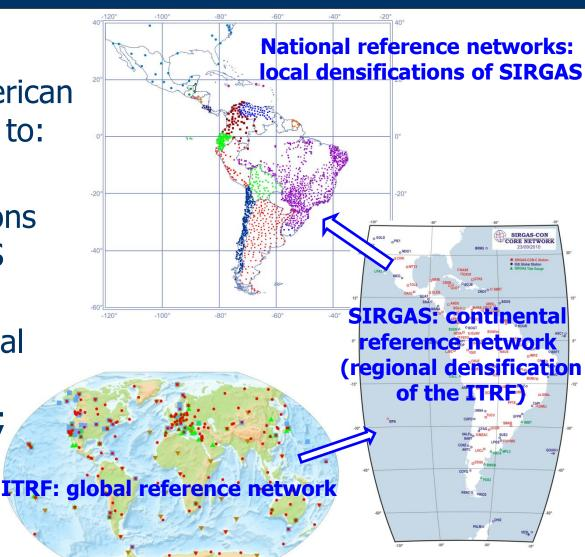


## **SIRGAS** objective



Make the ITRF easily available in all Latin-American and Caribbean countries to:

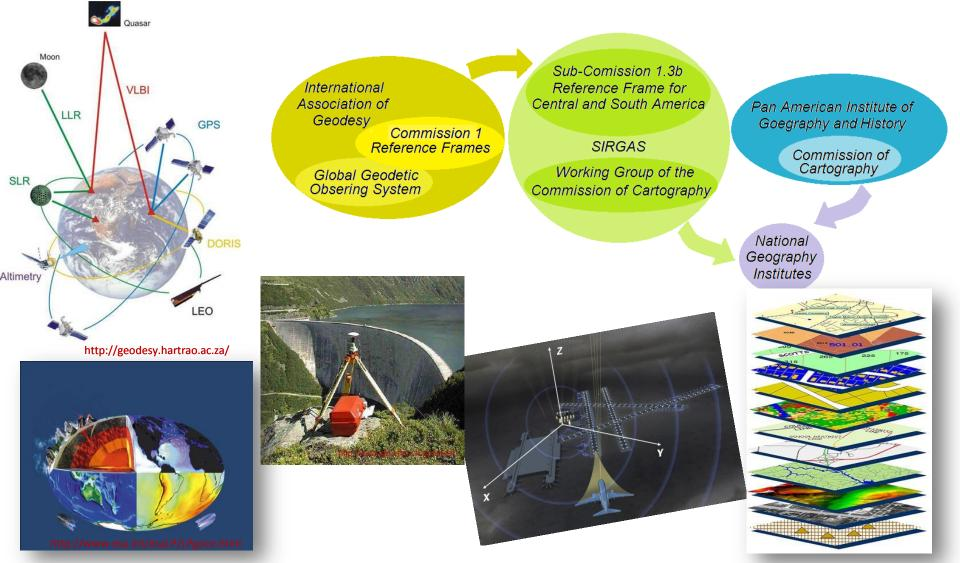
- guarantee consistency between reference stations on the ground and GNSS satellites in their orbits;
- provide the fundamental layer for the national geospatial infrastructure;
- allow global change and geodynamics studies.





SIRGAS www.sirgas.org

## A bridge from quasars to daily life

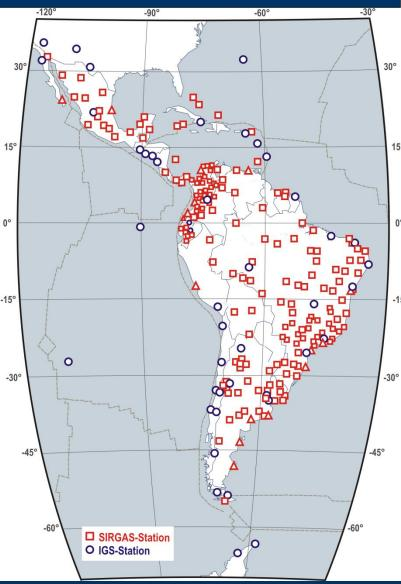






#### **SIRGAS-Con Network**

- Over 240 continuously observing GNSS receivers;
- 10 data centers;
- 9 processing centers (each station is processed by 3 analysis centers);
- 2 combination centers;
- Alignment to the global reference frame in two ways:
- 1. Multi-year solutions (station positions and velocities) w.r.t. ITRF.
- 2. Weekly station positions w.r.t. IGS weekly solutions.







### **Processing & Combination Centers**

Processing	centers			
	CEPGE (ECU), Ecuador	Instituto Geográfico Militar		
	CIMA (CIM), Argentina	Universidad Nacional de Cuyo		
CPAGS-LUZ	CPAGS-LUZ (LUZ), Venezuela	Universidad del Zulia		
	IBGE (IBE); Brazil	Instituto Brasileiro de Geografia e Estatistica		
<b></b>	IGAC (IGA), Colombia	Instituto Geográfico Agustín Codazzi		
	IGN-Ar (GNA), Argentina	Instituto Geográfico Nacional		
INEGI	INEGI (INE), Mexico	Instituto Nacional de Estadística y Geografía		
	SGM (URY), Uruguay	Servicio Geográfico Militar		
DGFI	DGFI (DGF), Germany	Deutsches Geodätisches Forschungsintitut		
Combination	centers			
	IBGE (ibe); Brazil	Instituto Brasileiro de Geografia e Estatistica		
DGFI	DGFI (sir), Germany	Deutsches Geodätisches Forschungsintitut		





### **Meetings and Schools**

SIRGAS activities are reported in yearly meetings, which have been realized since 1993.

Since 2009 SIRGAS teaches the "IAG-PAIGH-SIRGAS School on Reference Systems".



SIRGAS 2011 Meeting and School, Heredia, Costa Rica, August 2011

116 participants from 17 countries





- 1. Improving national reference frames by installing more continuously operating GNSS stations to monitor frame deformations.
- 2. Reference frame definition including seasonal variations.
- 3. Implementing transformation between preseismic and post-seismic frame realizations based on a deformation model derived from discrete (weekly) station positions.



#### **Seasonal position variations**



BRAZ-Up Component [mm] CUIB-Up Component [mm] -10 -20 POVE-Up Component [mm] -10 -20 NAUS-Up Component [mm] Λ mm -10 -20 

Most of the SIRGAS-CON stations present significant seasonal position variations (mainly in the Up component).

These variations are ignored when constant velocities are computed.



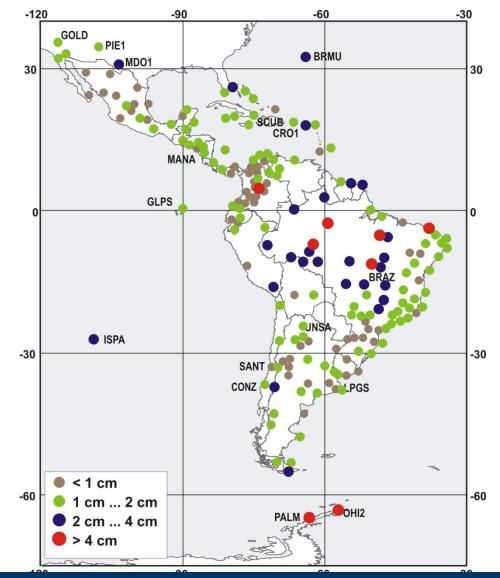
# Amplitude (cm) of seasonal variations in the height component of the SIRGAS-CON stations

33% of stations  $\rightarrow$  no pattern or amplitude < 1 cm 42%  $\rightarrow$  amplitude 1 ... 2 cm 20%  $\rightarrow$  amplitude 2 ... 4 cm 5%  $\rightarrow$  amplitude > 4 cm

SIRGAS

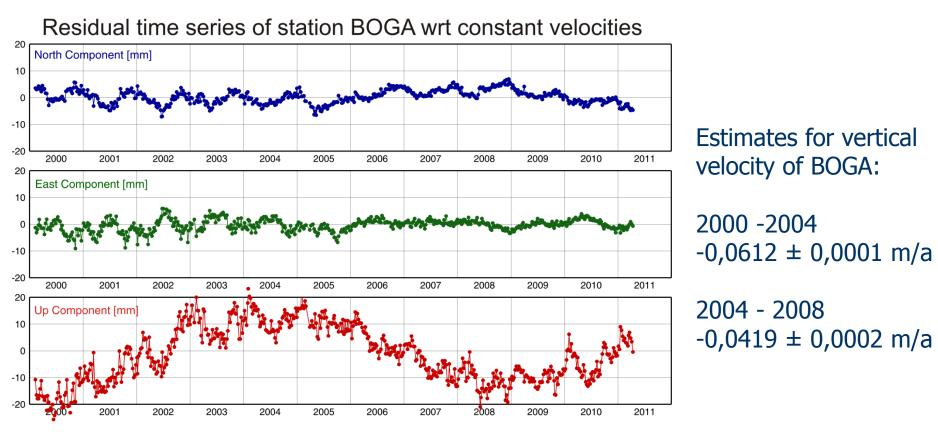
www.sirgas.org

→ Analysis and modelling of seasonal station positions variations within the reference frame computation.





#### SIRGAS www.sirgas.org Constant velocities are highly dependent on the considered time period



# $\rightarrow$ Increase length of time series to improve reliability of position variation estimates.

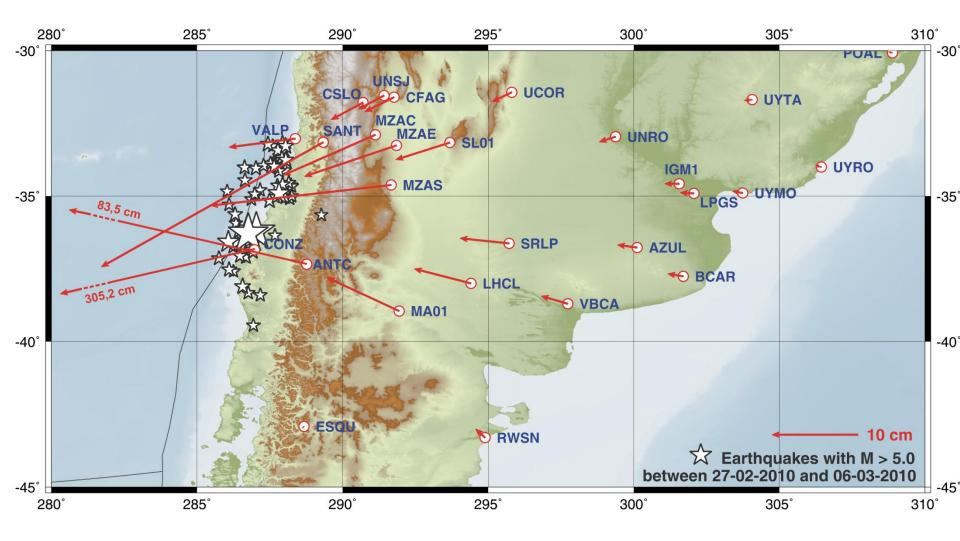




Location	Date	Mw	Coordinate change	Affected stations
Concepción, Chile	2011-02-12	6,1	2 cm	CONZ
Mexicali, Mexico 2010-04		7,2	23 cm	MEXI
Chile	2010-02-27	8,8	1 to 305 cm	23 stations
Costa Rica	2008-01-08	6,1	2 cm	ETCG
Martinique	2007-11-29	7,4	1 cm	BDOS, GTK0
Copiapo, Chile	2006-04-30	5,3	2 cm	COPO
Tarapaca, Chile	2005-06-13	7,9	6 cm	IQQE
Managua, Nicaragua	2004-10-09	6,9	1 cm	MANA
Arequipa, Peru	2001-06-23	8,4	52 cm	AREQ
El Salvador	Salvador 2001-02-13 7,8 4 cm S		SSIA	



#### **Co-seismic displacements caused by the 'Maule' Earthquake**



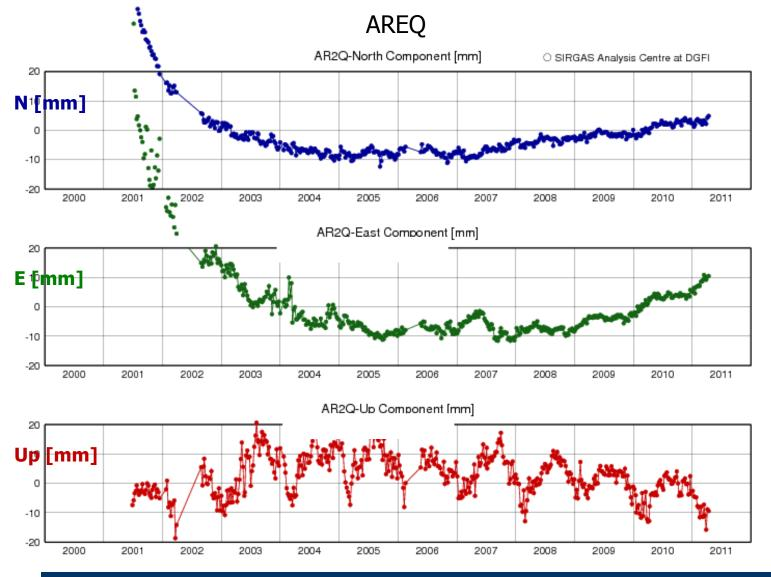


SIRGAS

www.sirgas.org

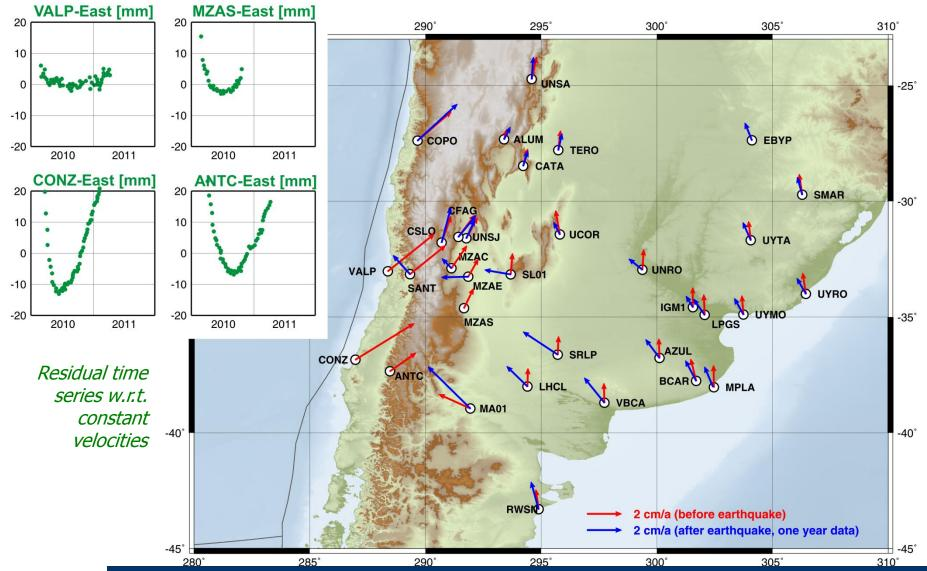


#### Not only co-seismic jumps, but also changes in the "normal" movement





# Comparison of pre-seismic and post-seismic (constant) velocities





SIRGAS

www.sirgas.org



SIRGAS is the regional densification of the ITRF in Latin America and the Caribbean.

SIRGAS is the backbone for all projects based on the generation and use of geo-referenced data in a national as well in an international level.

Besides to provide the reference coordinates for the development of practical applications such as engineering projects, digital administration of geographical data, geospatial data infrastructures, global navigation, etc., SIRGAS is also the platform for a wide range of scientific researches related to global change and geodynamics.

SIRGAS is also a capacity building platform in the Latin American and Caribbean region.





### Many thanks for your attention

## See more in WWW.Sirgas.org



#### Home > Home

_	25	
	1.0	12

Home
Overview
Definition
Realizations
SIRGAS-CON Network

National densifications

Velocity model

Vertical reference system

Working groups

Documentation

Meetings

SIRGAS School Sitios de interés

About the web page

About the web p

Sitemap Contact

Terms of use

#### Geocentric Reference System for the Americas

IAG Sub Commission 1.3b Working group of the PAIGH Cartography Commission

#### News:

#### SIRGAS Meeting 2011

The SIRGAS Meeting 2011 will take place in Heredia, Costa Rica, from 8 to 10 August, 2011. In this opportunity, the SIRGAS meeting is hosted by the Escuela de Topografía, Catastro y Geodesia of the Universidad Nacional (ETCG-UNA)... [more]

#### Third SIRGAS School on Reference Systems

A new version of the SIRGAS School on Reference Systems will take place during August 3 -5, 2011, in Heredia, Costa Rica, with the logistical support of the Escuela de Topografía, Catastro y Geodesia of the Universidad Nacional (ETCG-UNA) and the sponsorship of the International Association of Geodesy (IAG) and the Pan American Institute of Geography and History (PAIGH)...[more, in Spanish]

